# **Project Pictures**

## Meda Loop Road Culvert 1708



Figure 1: Looking towards outlet



Figure 3: Looking downstream from culvert



Figure 2: Wetland looking upstream from road

## Irish Road Culvert 1700




Figure 4: Inlet rom top of road

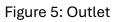




Figure 6: Substrate upstream from culvert

## Trask River Road Culvert 918



Figure 7: Inlet

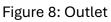




Figure 9: Looking downstream from road

## Sandlake Road Culvert SL22





Figure 10: Inlet

Figure 11:Outlet



Figure 12: Stream ditched along road